
Ballynalacken Wind Farm - Landscape and Visual Impact Assessment

National Road N78 at Cloneen


Viewpoint Ref: VP17







This planar projection panoramic model has been captured and prepared in accordance with the guidance set out in the Scottish Natural Heritage 2017 guidance 'Visual Representation of Wind Farms'. They are presented above in a non-standard, full project extent format to aid legibility. Please refer to the 53.5° planar projection photomontages and associated wirelines for correct representation of scale.



**Existing Turbines** 

**Permitted Turbines** 



Turbine Tip Height: Turbine Hub Height: Turbine Rotor Diameter: National Grid Cordinate (ITM) 657823 Easting: Northing: 676851 166.6 m Elevation:

Horizontal Field of View: 90 ° (planar projection) Principal Distance: (A1) 841 x 594 mm Paper size: Correct printed image size: Date and Time: 2023/12/05 10:46 Canon 5D Mark II Camera: Fixed 50mm Camera Height: 1.7m (AGL)

Nearest Turbine: 820 x 130 mm


Direction (clockwise from Grid N): Distance to Nearest Visible Turbine:



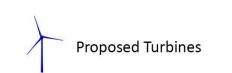


53.5° Wireframe View

View flat at a comfortable arm's length



This planar projection panoramic model has been captured and prepared in accordance with the guidance set out in the Scottish Natural Heritage 2017 guidance 'Visual Representation of Wind Farms'. They are presented above in a non-standard format to aid legibility.









Horizontal Field of View: 53.5° (planar projection)
Principal Distance: 812.5 mm Principal Distance: Correct printed image size:

676851

Northing:

Elevation:

(A1) 841 x 594 mm 820 x 260 mm National Grid Cordinate (ITM)

Direction (clockwise from Grid N): Distance to Nearest Visible Turbine: Nearest Turbine:

Camera: Canon 5D Mark II

